


Contains Ordnance Survey data © Crown copyright and database rights (2021) 0100031673.

© This drawing and its content are the copyright of SLR Consulting Ltd and may not be reproduced or amended except by prior written permission. SLR Consulting Ltd accepts no liability for any amendments made by other person



Eye level: Direction of view: 70° Nearest turbine: 31.458 km

OS reference: 257801 E 948875 N 744.42 m AOD

Horizontal field of view: Principal distance: Paper size: Correct printed image size: 820 x 260 mm

90° (cylindrical projection) 522 mm 841 x 297 mm (half A1)

ale	Forss Extension 3	Kirkton				Achairn
ension	Forss Extension		Weydale Farm		Strathy South	
	Forss		Limekiln Extension		Cogle Moss	Achlachan Bad a Cheo
	Hill of Lybster	Strathy North				Bilbster Camster
		Baillie	Strathy Wood			Causeymire Tache
		Taigh Na Muir Dunnet	Limekiln S36 Variation	Slickly		Halsary
		<b>U</b>	Lochend	Stroupster		Wathegar 2
						Wathegar
						Tormsdale


















Figure 7.21a Viewpoint 17: Ben Loyal Cumulative Wireline

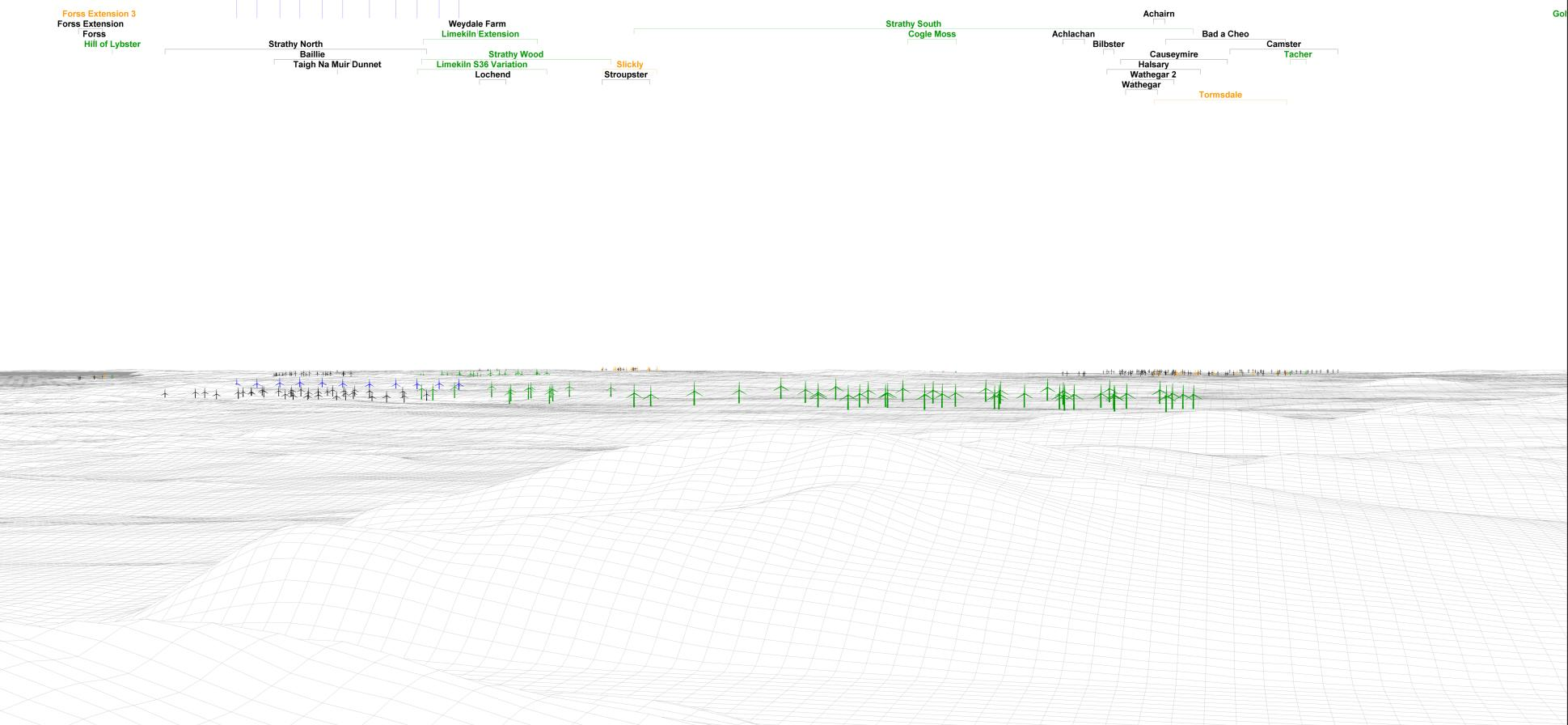
	Bettyhill Dounreay Tri	Armadale Bettyhill Extension	
Wireline view			

257801 E 948875 N OS reference: Eye level: 744.42 m AOD Direction of view: 70° Nearest turbine: 31.458 km

Horizontal field of view: Principal distance: Paper size: Correct printed image size: 820 x 260 mm

53.5° (planar projection) 812.5 mm 841 x 297 mm (half A1)





N

Legend					
$\wedge$	Kirkton				





Figure 7.21b Viewpoint 17: Ben Loyal Wireline